

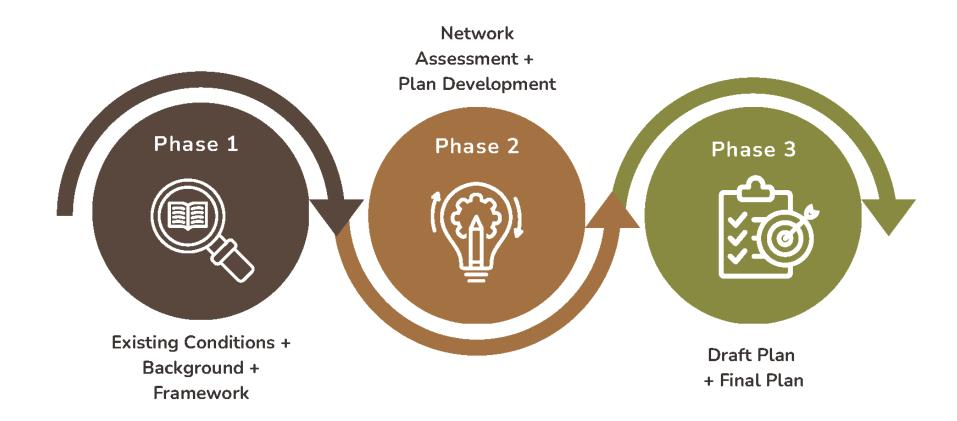


MASTER TRANSPORTATION PLAN

Council Meeting May 15, 2024



PROCESS







ENGAGEMENT

- First Nation Outreach
- Online Survey #1
- Interviews with key groups
- Online Survey #2
- Council Presentations
- Online Survey #3
- Open House







Council

- Fuller Lake Connection
- More Details / Information on Scenic Roads
- Lack of Desire for 4 Lanes
- Desire for Prioritized Actions and Quick Builds
- Cost to Implement









Council Motion

- Publish Plan on Connect North Cowichan in advance of open house
- Forward draft to the Environmental Advisory Committee for Feedback
- Prepare a 'What We Heard' report
- Seek Early Engagement and Consultation with
 - First Nation where projects many have mutual / direct benefits
 - Other government bodies where plan may impact levels of service or physical infrastructure
- Prioritize the Recommendations
 - Related to bylaws, policy, and budgets
 - To incorporate into a multi-year capital and annual roads capital budget





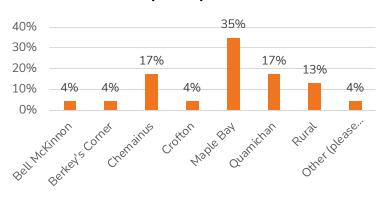
Environmental Committee

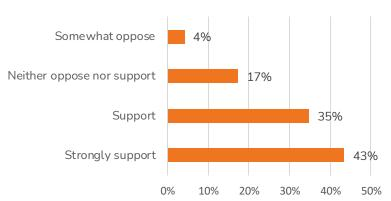
- Consider wording that speaks to flexibility in uses and expansion of rights of way; alternative options in cross sections and methods of acquisition
- Add statement articulating the plan horizon and frequency for updates
- Continue to support implementation of active transportation solutions that consider safety and accessibility issues including separation of vehicles and path users, eco-friendly firm surface pathways, electric charging for other non-vehicle users, public end of trip facilities for cyclists
- Increase commentary and add to maps potential future use of E&N corridor as a transportation corridor
- Consider addition of a scenic local cross-section to acknowledge road segments that don't fit into arterial/collectors
- For multi-use pathway segments, to provide consideration for pathways on both sides of the road



Connect North Cowichan & Open House

- Plan & Survey #3 published to Connect North Cowichan Feb 23 March 18, 2024
- Received 23 online comments
- Held Open House on March 7, 2024 in Lobby of Aquatic Centre
- Total of 30 members of the public attended
- Level of Support for the MTP Directions = 78%
- Mix of people from different areas and range in age from 30-79









Connect North Cowichan & Open House Key Themes

- Road Network:
 - Design roads to maximize safety for all users
 - Prioritize / improve identified intersections in Plan
 - Address on-going speed concerns
- Pedestrian Network:
 - Plan is comprehensive
 - Ensure facilities designed with pedestrians in mind
 - Improve accessibility standards
 - When multi-use paths get busy consider separation





Connect North Cowichan & Open House Key Themes

- Cycling Network:
 - Largely supportive
 - Prioritize separating vehicles from bikes
 - Prioritize facility projects where gaps to key destinations (schools, community centre, growth centres)
 - TCH major barrier to safely cross for cyclists
- Transit Network:
 - Transit service and frequency is lacking
 - Critical part of future network
- Other:
 - Portion not supportive based on high costs & supporting sustainable transportation modes over vehicles

 MUNICIPALITY OF

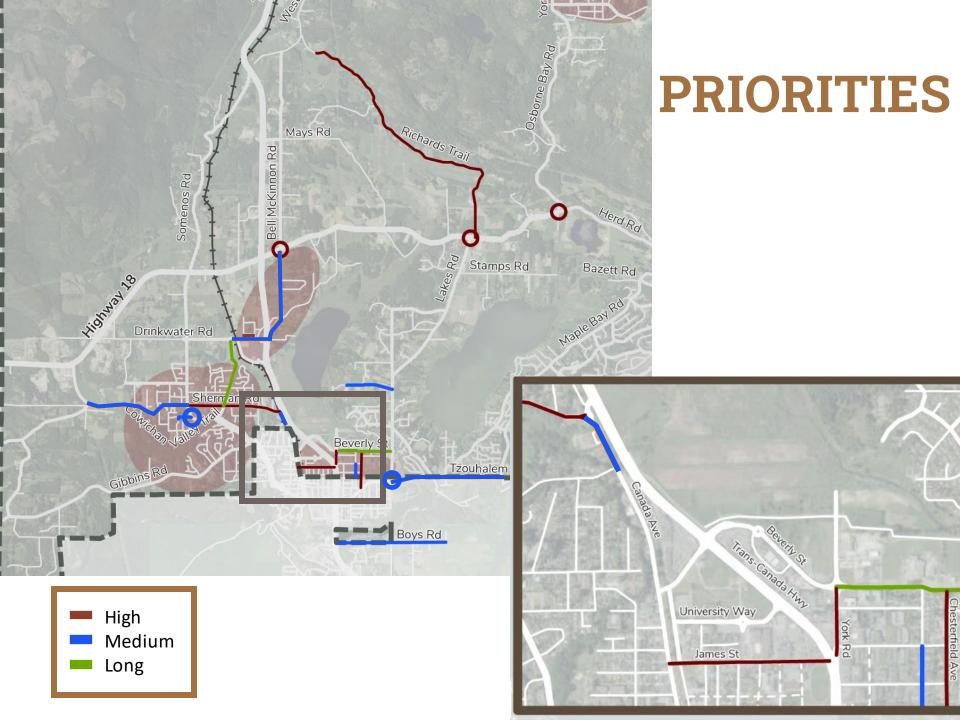


PRIORITIES











COST IMPLICATIONS

- Adds on average \$4.7 million/year to existing \$3-4 million Roads Budget
- Projects can be pushed/bumped at Council discretion, but extends time to implement
- Grants and Developer Cost Charges / Amenity Contributions may offset portions of costs
- Building one key cycling connection per year builds momentum and is recommended in first five years
- Investment in Sustainable Transportation draws Development



